

Welcome to the Debut of RCO360°...





What is RCO360°? It's the latest version of RCO3®/Matrix from CoreLogic®.

It unifies listing data and Realist® property data, allowing Realcomp MLS Subscribers to search across both data sets at one time.

The result is a truly propertycentric multiple listing platform that gives you a 360-degree view of properties in your market.





Benefits:

More Efficient Workflow

☑ Leverage Realist ® tax data without launching a separate program and leaving the MLS workflow.

Easy and Familiar

☑ Search, view results, print and email reports for tax data the same way as listings.

☑ All searches and displays are created inside of RCO3®/Matrix, providing a consistent and familiar user experience.

Create a CMA

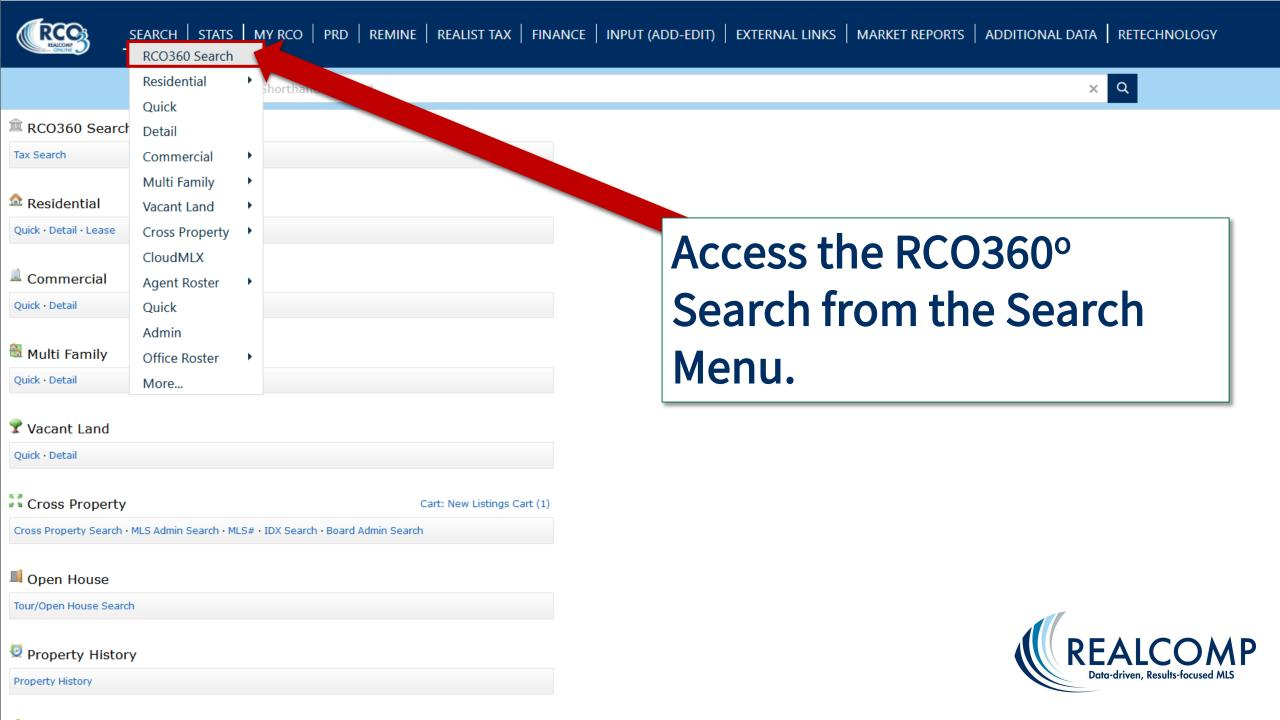
☑ Including On and Off-MLS Sales) by pulling comparable properties from the combination search

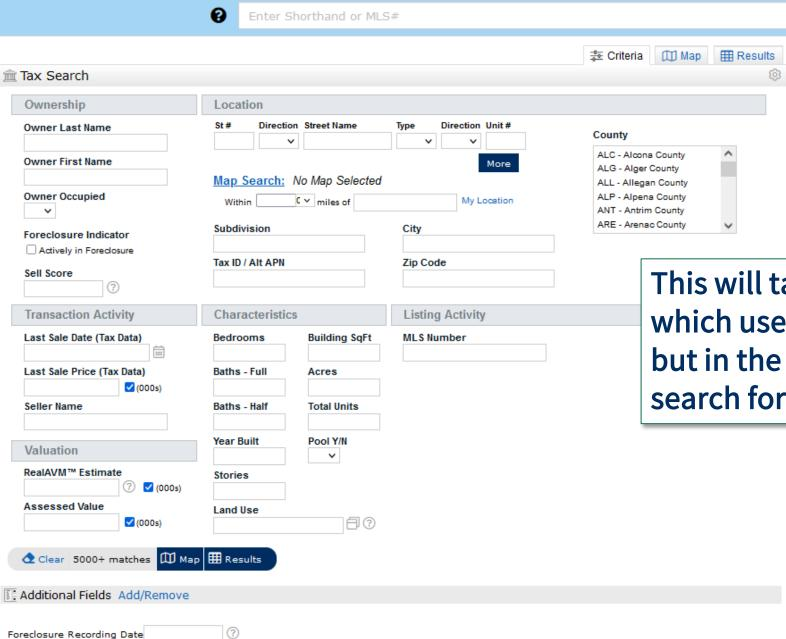
Better Technology

☑ The HTML interface works well on computers and tablets – no plugins required.

☑ Enjoy the stability and speed of RCO3®/Matrix







This will take you to the Tax Search which uses the same fields as in Realist, but in the familiar RCO3®/Matrix-style search form.





SEARCH | STATS | MY RCO | PRD | REMINE | REALIST TAX | FINANCE | INPUT (ADD-EDIT) | EXTERNAL LINKS

? Enter Shorthand or MLS#

				♣ Criteria Map ■ Results				
Tax Search				6				
Ownership	Location							
Owner Last Name	St # Directi	ion Street Name	Type Direction Unit#	County				
Owner First Name	Map Search:	No Map Selected	MUS - Muskegon County NEW - Newaygo County OAK - Oakland County					
Owner Occupied	Within	C v miles of	My Location	OCE - Oceans County OGE - Ogemaw County				
Foreclosure Indicator	Subdivision		City	ONT - Ontonagon County				
Sell Score	Tax ID / Alt APN		Zip Code					
Transaction Activity	Characteristi	cs	Listing Activity					
Last Sale Date (Tax Data)	Bedrooms 3+	Building SqFt 2000-2500	MLS Number					
Last Sale Price (Tax Data)	Baths - Full	Acres						
Seller Name	Baths - Half	Total Units						
Valuation	Year Built	Pool Y/N						
RealAVM™ Estimate	Stories							
Assessed Value ✓ (000s)	Land Use	10						
♦ Clear 244 matches	Results							
Additional Fields Add/Remove								
reclosure Recording Date	?							



Hello, Fran 🕶

🏗 Criteria 🔲 Map 🏻 🖽 Results

SEARCH | STATS | MY RCO | PRD | REMINE | REALIST TAX | FINANCE | INPUT (ADD-EDIT) | EXTERNAL LINKS | MARKET REPORTS | ADDITIONAL DATA | RETECHNOLOGY

x Q **8** Enter Shorthand or MLS# Recent Searches 5

						- ontone	Mb mah III	1000.110										
ious Next	• 1-25 of 244 Check	ed 0 All · Nor	ne • Page	Display Tax	Grid	∨ at 25 \	per page	©										
Status	Property ID (Tax/AP	N Owner Name	Address	City Name	Zip	Subdivision	Land Use	Recording Date	Deed Type	Sale Price	Building SqFt	Beds	Baths (Total	Stories	Yr Built	Acres	SEV (Assessed	Tax Amount School District N
SOLD	1523303009	Ramon Ganza	rı 1698 Farnborough DR	Rochester Hills	48307	Eddington Farn	m Sfr	12/09/2022	Warranty Deed	\$536,340	2,452	3	3	2.00	1993	0.210	\$185,010	\$2,914.47 Rochester
SOLD	2523303018	Alexander J Ki	n 1711 Hudson AVE	Royal Oak	48067	Royal Society H	H Sfr	11/18/2022	Warranty Deed	\$348,000	Tax:2,018 MLS:1,35	5 4	2	1.50	1952	0.147	\$142,680	\$3,265.61 Royal Oak
SOLD	1727255008	Farnoosh Sokh	ni 570 Wolverine DR	Wolverine Lak	e 48390	Schulte-Hoffma	a Sfr	11/15/2022	Warranty Deed	\$620,000	2,432	Tax:4 MLS:3	2	2.00	1927	0.477	\$223,230	\$4,359.76 Walled Lake
SOLD	0428201014	Mark Bolks & L	€ 1042 Eugene DR	Oxford	48371	Woodland Man	nc Sfr	12/27/2022	Warranty Deed	\$229,900	Tax:2,387 MLS:1,31	3	2	1.00	1960	0.390	\$91,790	\$2,082.23 Oxford
SOLD	1808384004	Harvey Pennin	g 6667 High Ridge RD	West Bloomfie	ılı 48324	West Bloomfie	lı Sfr	11/07/2022	Warranty Deed	\$363,800	2,063	3	Tax:3 MLS:2	1.00	1990	0.230	\$160,040	\$2,377.15 Walled Lake
SOLD	0812302046	Jamie S Maier	8840 Thendara BLVD	Clarkston	48348	Thendara Park	Sfr	12/28/2022	Deed	\$325,000	Tax:2,327 MLS:1,78	3	3	1.00	1995	0.600	\$154,600	\$2,348.96 Clarkston
SOLD	2309380011	Krysten & Jaim	ne 34698 Bunker Hill DR	Farmington Hi	ll: 48331	Farmington Gre	e Sfr	11/14/2022	Warranty Deed	\$380,000	2,050	4	Tax:3 MLS:2	2.00	1978	0.190	\$154,620	\$3,692.63 Farmington
SOLD	1712228012	Sophia Sperof	f 2470 Hoover AVE	West Bloomfie	d 48324	Union Lake- C	o Sfr	12/07/2022	Warranty Deed	\$350,000	2,325	Tax:4 MLS:3	2	2.00	1940	0.170	\$96,370	\$2,106.89 Walled Lake
SOLD	2018476003	Wajid Syed & S	S 4170 Brandywyne DR	Troy	48098	Greentrees Eas	st Sfr	12/20/2022	Warranty Deed	\$585,000	Tax:2,131 MLS:2,46	Tax:3 MLS:4	Tax:3 MLS:2	2.00	1967	0.340	\$173,570	\$3,431.86 Troy
SOLD	1430301010	Gary Davis	128 Telegraph RD	Pontiac	48341	Indian Village	Sfr	11/18/2022	Warranty Deed	\$155,000	Tax:2,135 MLS:1,31	Tax:3 MLS:4	1	1.50	1930	0.105	\$43,710	\$1,832.34 Pontiac
SOLD	0820452018	Kevin & Kelli Z	n 25 Buffalo ST	Clarkston	48346	Assrs Of Clarks	s Sfr	11/10/2022	Warranty Deed	\$426,000	2,132	4	2	2.00	1861	0.294	\$176,900	\$3,265.76 Clarkston
SOLD	0231301012	Christina & Ma	r 7049 Holly RD	Holly	48442	Zehnder Cond	o Condominium	12/27/2022	Warranty Deed	\$320,000	Tax:2,494 MLS:3,02	2 3	2	1.75	1901		\$131,950	\$2,918.63 Holly
SOLD	2518105045	Matthew T Misi	ia 2923 Ellwood AVE	Berkley	48072	Berkley School	Sfr	11/18/2022	Warranty Deed	\$415,000	Tax:2,365 MLS:1,72	2 3	Tax:3 MLS:2	2.00	2006	0.123	\$189,330	\$6,253.48 Berkley
PEND	1827104008	Roshawnda Ro	4837 Thorntree DR	West Bloomfie	eli 48322	Bloomfield Mea	a Sfr	01/04/2023	Warranty Deed	\$330,000	2,419	4	Tax:3 MLS:2	2.00	1969	0.350	\$151,230	\$2,344.73 W Bloomfield
	2322451005	Timothy R & T	h 24328 Power RD	Farmington Hi	ll: 48336	Farmington Hil	l: Sfr	12/13/2022	Warranty Deed	\$256,000	2,212	3	1	1.00	1952	1.810	\$111,680	\$3,259.56 Farmington
SOLD	2025427034	Bradley Miller	2051 Stratford DR	Troy	48083	Carlston Heigh	t Sfr	01/11/2023	Warranty Deed	\$245,000	Tax:2,216 MLS:1,26	3	Tax:2 MLS:1	1.00	1966	0.170	\$106,210	\$2,426.73 Warren Con
SOLD	2424304017	Marvin J Tick	25530 Southfield RD Uni	it Southfield	48075	Le Chateau Oc	c Condominium	12/09/2022	Warranty Deed	\$237,000	2,272	3	Tax:3 MLS:2	1.00	1967		\$66,220	\$3,496.38 Southfield
SOLD	2530332023	Aodre & Monic	a 15000 Kenwood ST	Oak Park	48237	Oak Park Man	o Sfr	11/17/2022	Warranty Deed	\$219,000	Tax:2,404 MLS:1,60	3	Tax:3 MLS:2	1.00	1956	0.115	\$89,100	\$4,635.62 Oak Park
SOLD	1904402002	Arlene Pierret	& 210 Berkshire RD	Bloomfield Hill	s 48302	Bloomfield Hig	h Sfr	11/14/2022	Warranty Deed	\$640,000	Tax:2,143 MLS:2,20	3	Tax:3 MLS:2	1.00	1986	1.923	\$247,150	\$6,198.14 Bloomfield Hills
SOLD	2505305047	Elizabeth Kuhr	3717 Greenway AVE	Royal Oak	48073	Memorial Park	Sfr	11/07/2022	Warranty Deed	\$258,500	Tax:2,200 MLS:1,10	3	Tax:2 MLS:1	1.00	1959	0.150	\$100,520	\$2,267.94 Royal Oak
SOLD	<u>1931102016</u>	Barbara M Urb	is 6770 Halyard RD	Bloomfield Hill	s 48301	Meadowlake Fa	a Sfr	11/15/2022	Warranty Deed	\$354,500	2,364	3	3	1.00	1954	0.815	\$183,430	\$2,854.15 Birmingham
SOLD	2430426036	Adalberto R O	rt 23251 Beech RD	Southfield	48033	Blackwoods Fo	n Sfr	12/21/2022	Warranty Deed	\$360,000	2,103	Tax:3 MLS:4	Tax:3 MLS:2	2.00	1955	0.460	\$97,620	\$4,953.53 Southfield
	1818452011	Nathan D Farh	a 4336 Bankside AVE	West Bloomfie	eli 48323	Twin Beach Gol	lf Sfr	11/28/2022	Warranty Deed	\$297,500	2,120	3	2	1.00	1959	0.230	\$92,980	\$1,782.66 Walled Lake
■ QUWTF	1508303004	Vinay K Vasan	tl 2957 Powderhorn Ridge	FRochester Hills	48309	Shadow Woods	SI Sfr	11/21/2022	Warranty Deed	\$400,000	2,178	3	Tax:3 MLS:2	1.00	1979	0.230	\$174,680	\$2,478.25 Rochester
SOLD	0309400043	Timothy J & De	e 100 Corey LN	Ortonville	48462		Sfr	11/14/2022	Warranty Deed	\$465,000	2,342	Tax:3 MLS:4	Tax:2 MLS:3	1.00	1991	3.880	\$169,960	\$2,302.82 Brandon

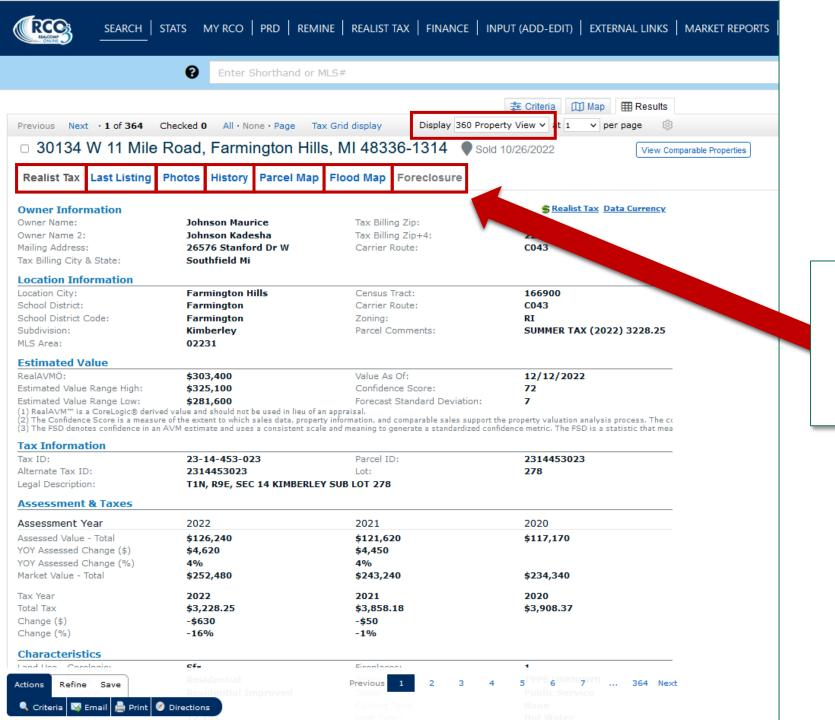
Refine Save

is 'OAK - Oakland County' le Date is 02/01/2023 to 11/03/2022

ring is 2000 to 2500 244 results in 0.30 seconds.

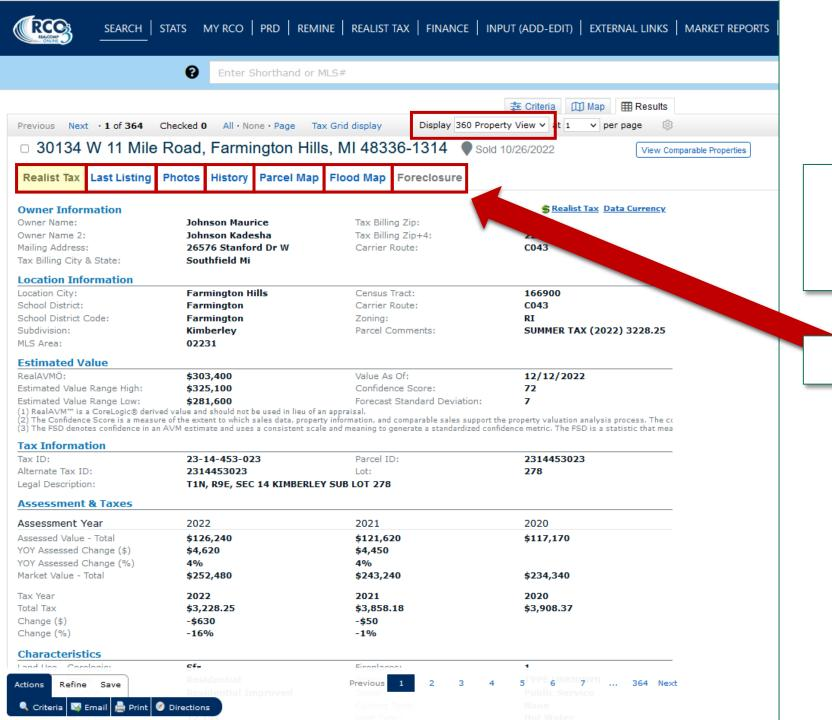
Tax Grid display





The new 360 Property
View includes
7 different, easily accessible,
tabs of data.

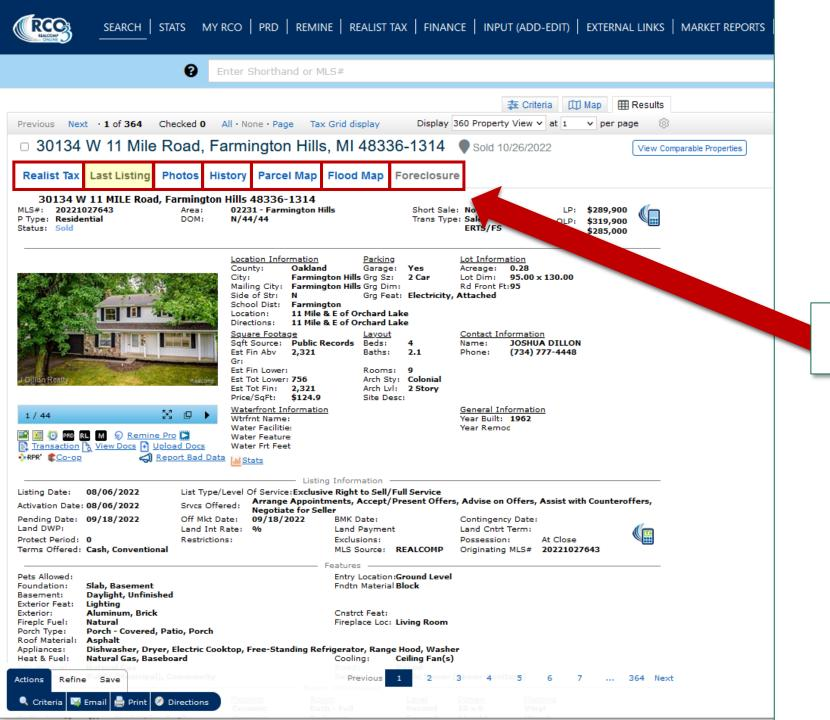




Each one provides you with access to a different data set for that property.

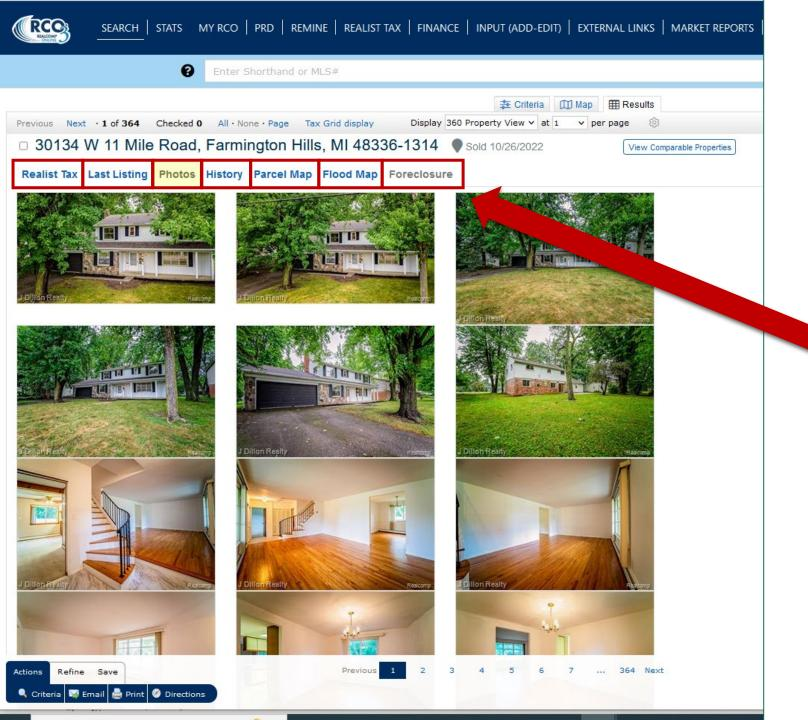
Realist Tax





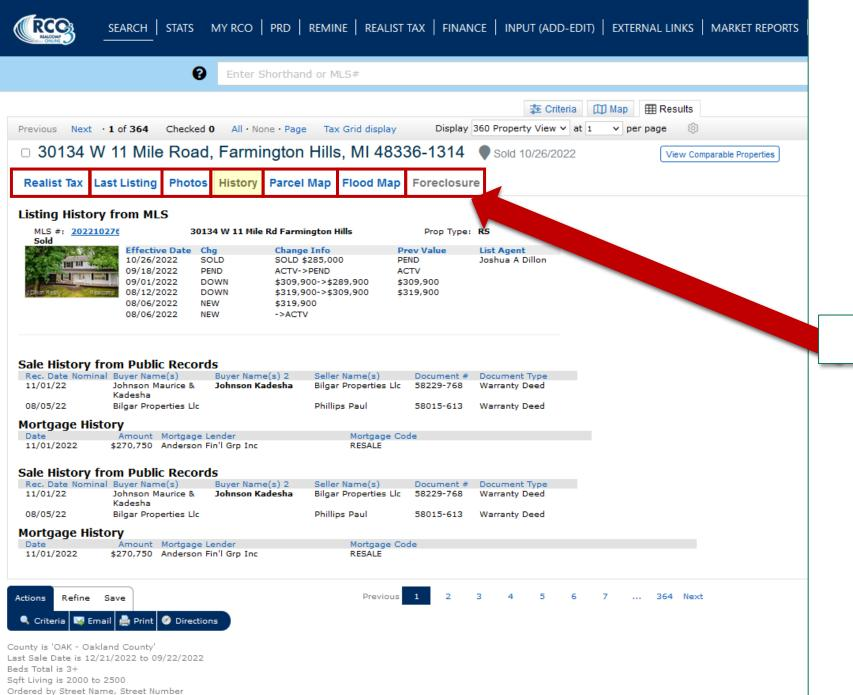
Last Listing





Photos from Last Listing

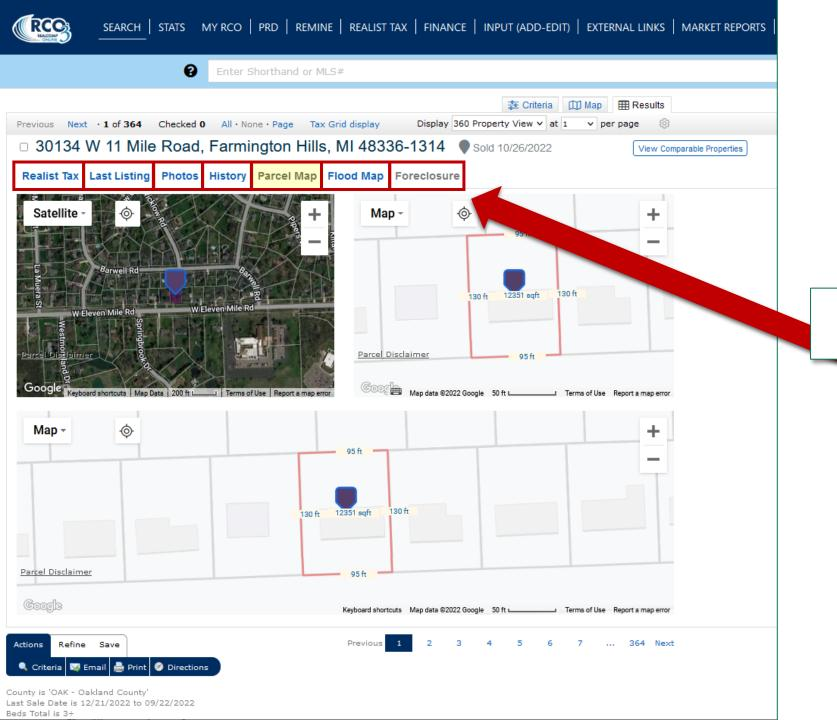




Found 364 results in 0.02 seconds.

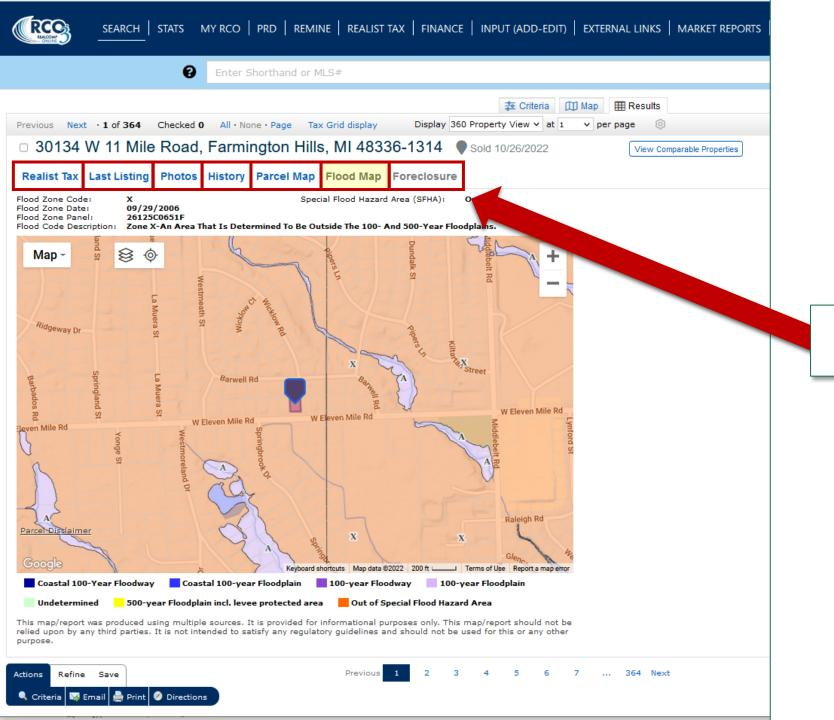
History (when available)





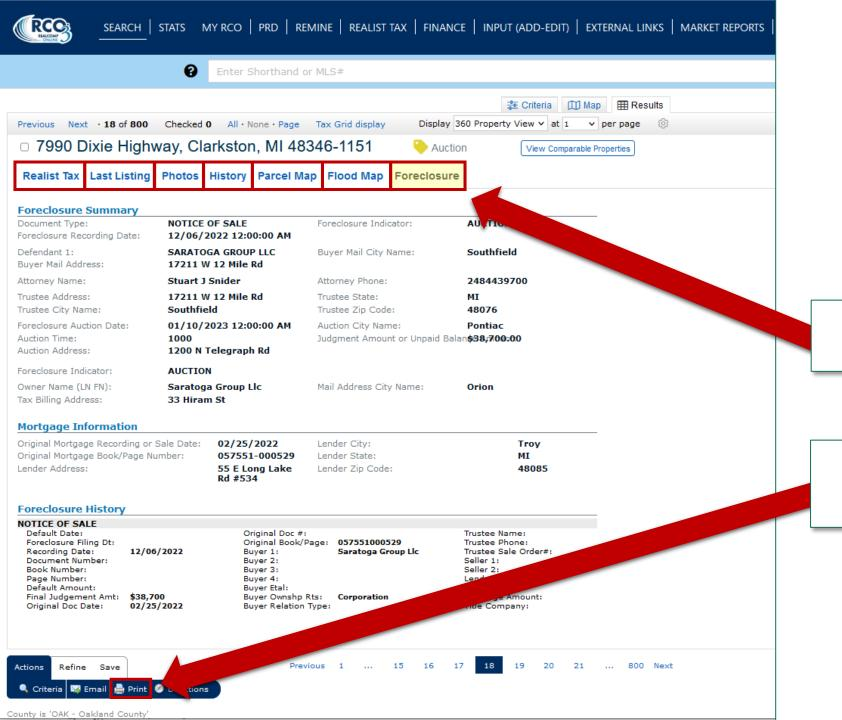
Parcel Map





Flood Map



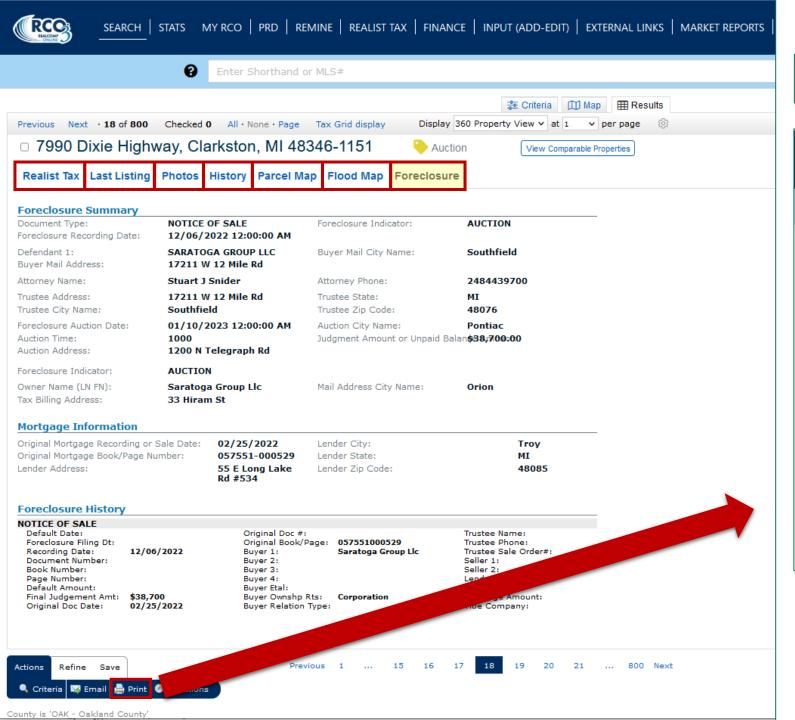


Foreclosure data

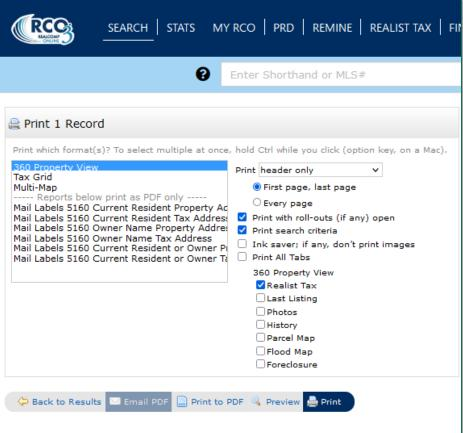
(when available)

MLS Subscribers can choose which content to print.

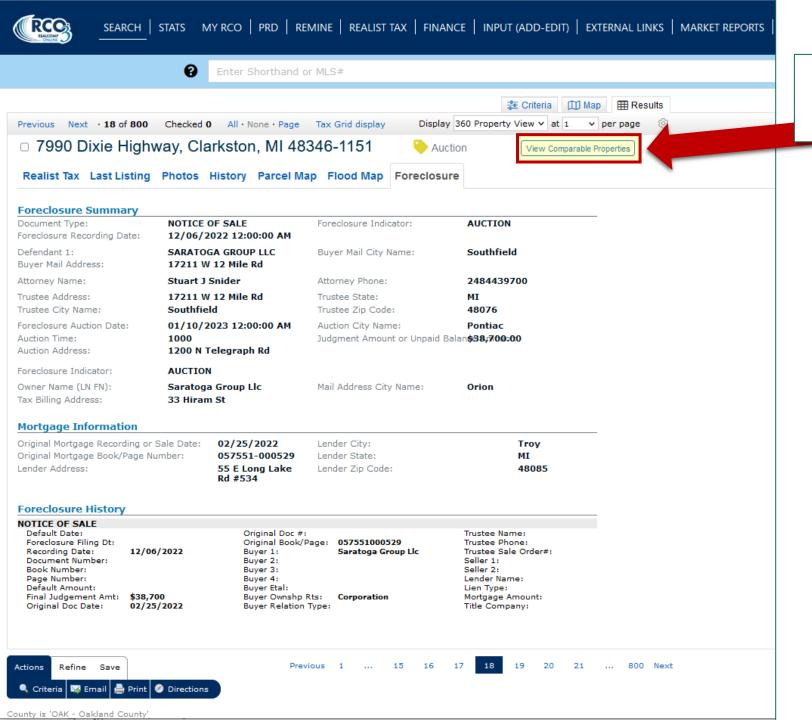




And the format to print.







Find comparable properties automatically to use in a CMA.



Contact Realcomp's Customer Care Department at support@realcomp.com with any questions you have about RCO360°.

Thank you!

